

Figure Z1. Proportion of Lakeville Residents in the Census and Survey by Age Group.

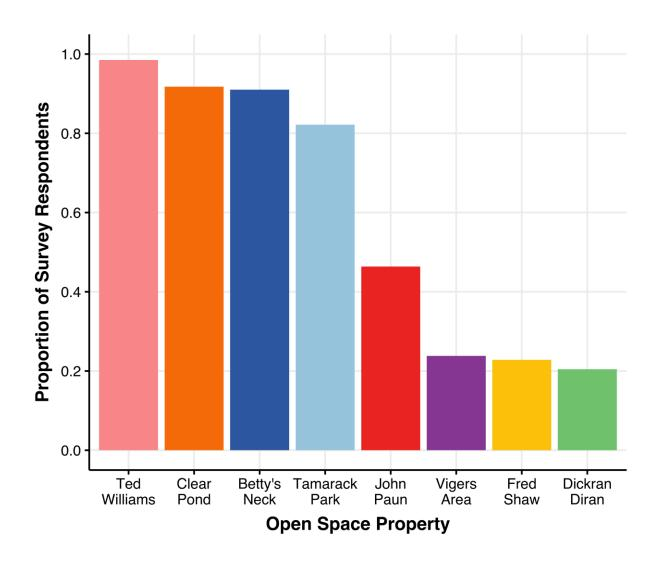


Figure Z2. Proportion of Survey Respondents who have heard of each Open Space Property.

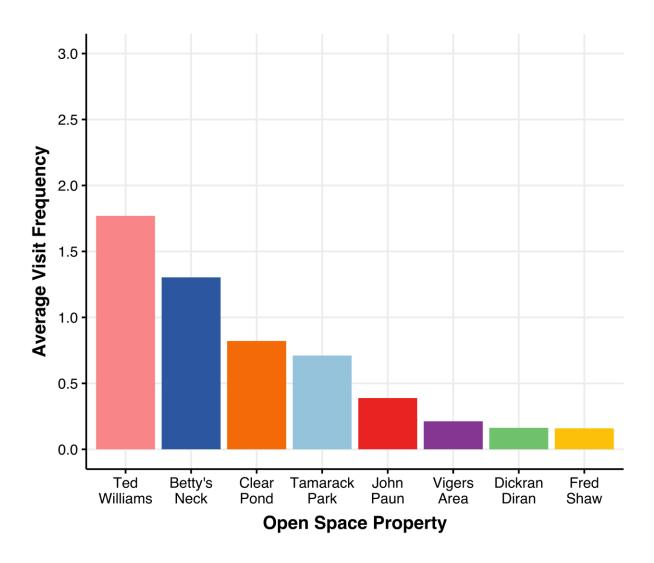


Figure Z3. Average Visit Frequency of a Lakeville family by Open Space Property. Note that Frequency is not the number of occurrences; see the text for its definition.

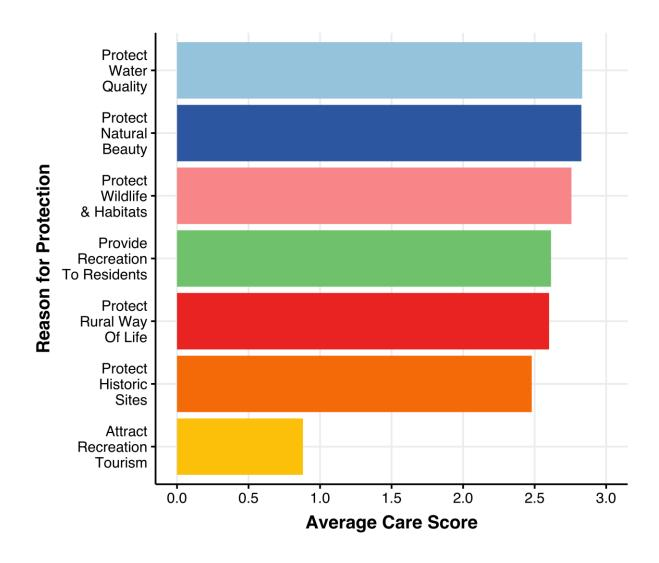


Figure Z4. Average Care Score for various potential reasons for protecting open spaces in Lakeville. See the text for how Care Score is defined.

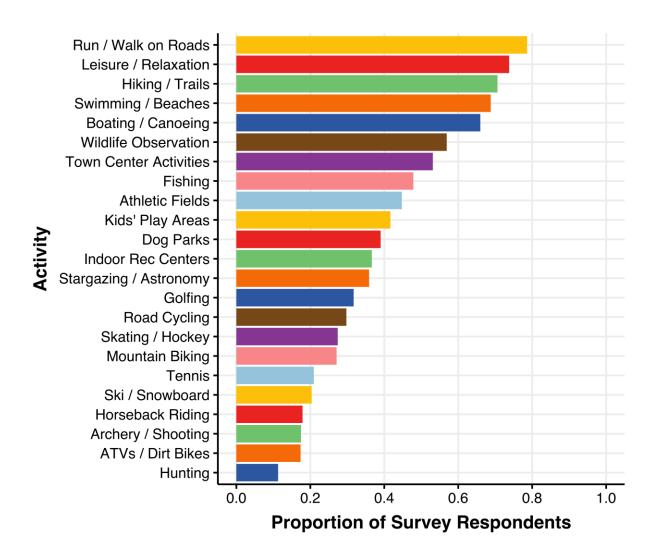


Figure Z5. Proportion of survey respondents for whom a member of their household either does or would like to do a given recreational activity.

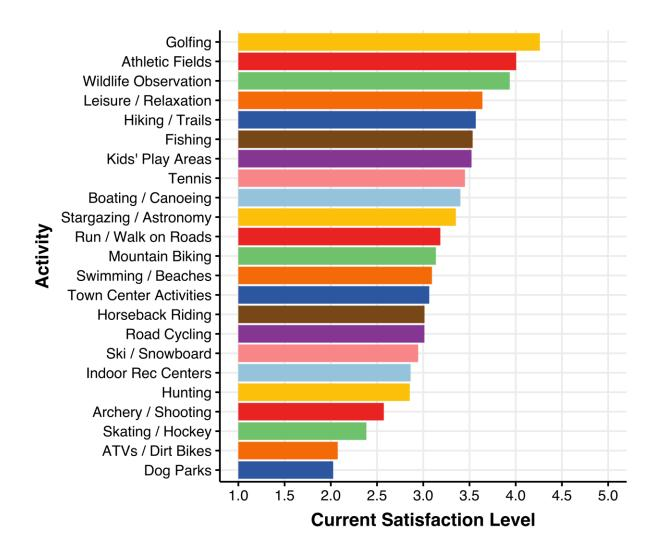


Figure Z6. Average satisfaction level for each activity. "1" indicates "Very dissatisfied" and "5" indicates "Very satisfied".

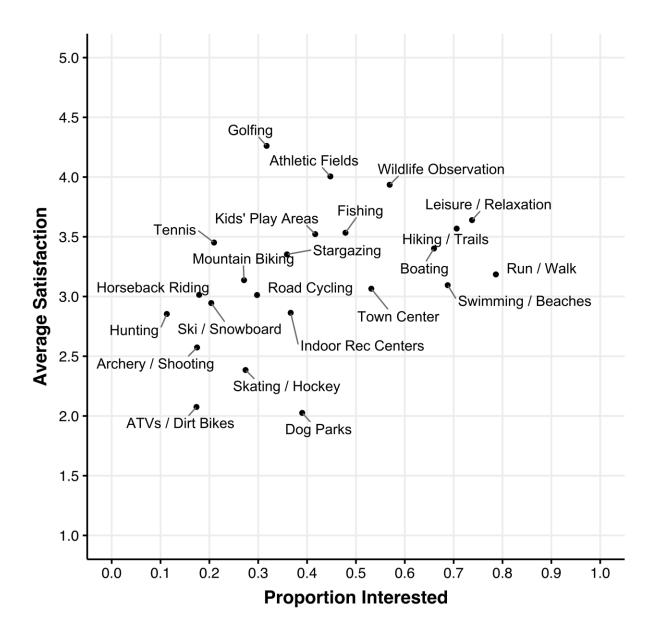


Figure Z7. Scatterplot of interest and satisfaction of recreational activities among respondents.

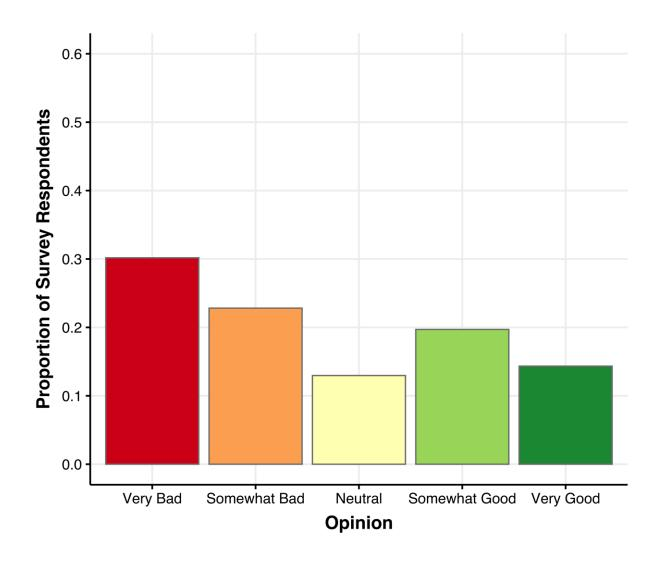


Figure Z8. Opinions about the Lakeville Hospital site redevelopment for industrial use.

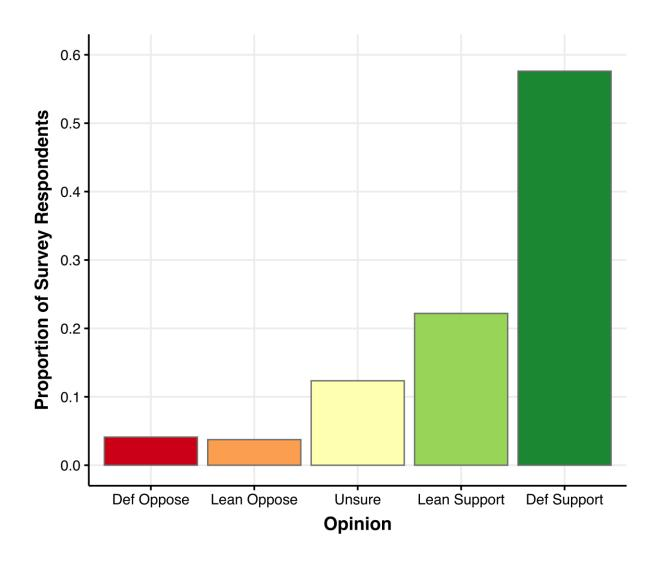


Figure Z9. Proportion of residents who support or oppose adopting the Community Preservation Act in Lakeville.

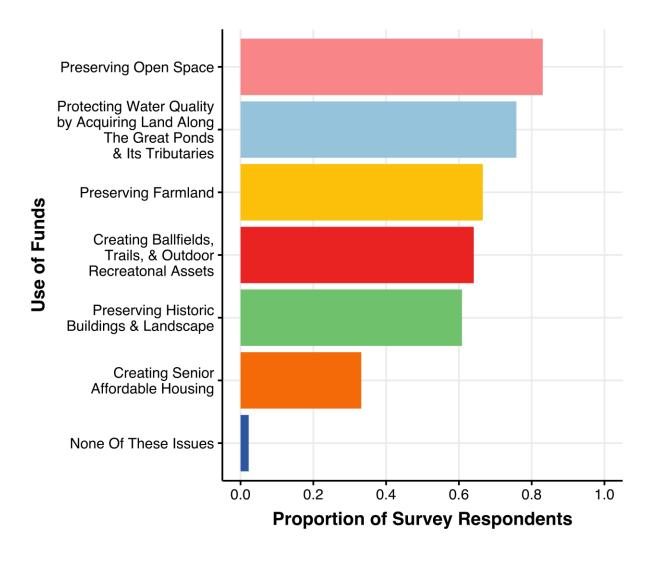


Figure Z10. Proportion of residents who support the use of CPA funds for various purposes.



2021 Open Space & Recreation Survey

\$100 Raffle for Participants!

What is It?

The Town of Lakeville is conducting a survey to get your opinion on open spaces and recreation areas in Lakeville.

How do I participate?

Visit the link below on your computer, or find a paper version of the survey at the Lakeville Town Library or Senior Center by August 30.

www.surveymonkey.com/R/ LakevilleOpenSpace